RESOLUTION NO.

A RESOLUTION OF THE CITY COUNCIL OF THE CITY OF PASADENA
APPROVING FINAL TRACT MAP NO. 73639,
FOR THE SUBDIVISION OF FIVE EXISTING AIRSPACE PARCELS TO CREATE
EIGHT AIRSPACE PARCELS FOR MIXED-USE PURPOSES
AT 260 - 386 EAST COLORADO BOULEVARD

WHEREAS, the Subdivision Hearing Officer of the City of Pasadena approved the Tentative Tract Map No. 73639 on February 17, 2016; and

WHEREAS, the Department of Public Works of the City has determined that the developer of said tract map has complied with all conditions of approval and other standards and requirements imposed by the City;

NOW, THEREFORE, BE IT RESOLVED by the City Council of the City of Pasadena as follows:

- 1. That Final Tract Map No. 73639, for the subdivision of five existing airspace parcels to create eight airspace parcels for mixed-use purposes, at 260 386 East Colorado Boulevard, presented herewith, is approved; and
- 2. The offer of dedication for public sidewalk purposes as shown on said map and presented herewith, is approved and accepted; and
- 3. The City Clerk is authorized and directed to execute the Certificate on the map showing the City's approval of said map.

Adopted at the	_ meeting of the City Council on the	day of
 , 2017, by the followi	ng vote:	
AYES:		
NOES:		,
ABSENT:		
ABSTAIN:		
	MARK JOMSKY, City Clerk	

Approved as to form:

Brad L. Fuller

Assistant City Attorney

TRACT NO. 73639

IN THE CITY OF PASADENA

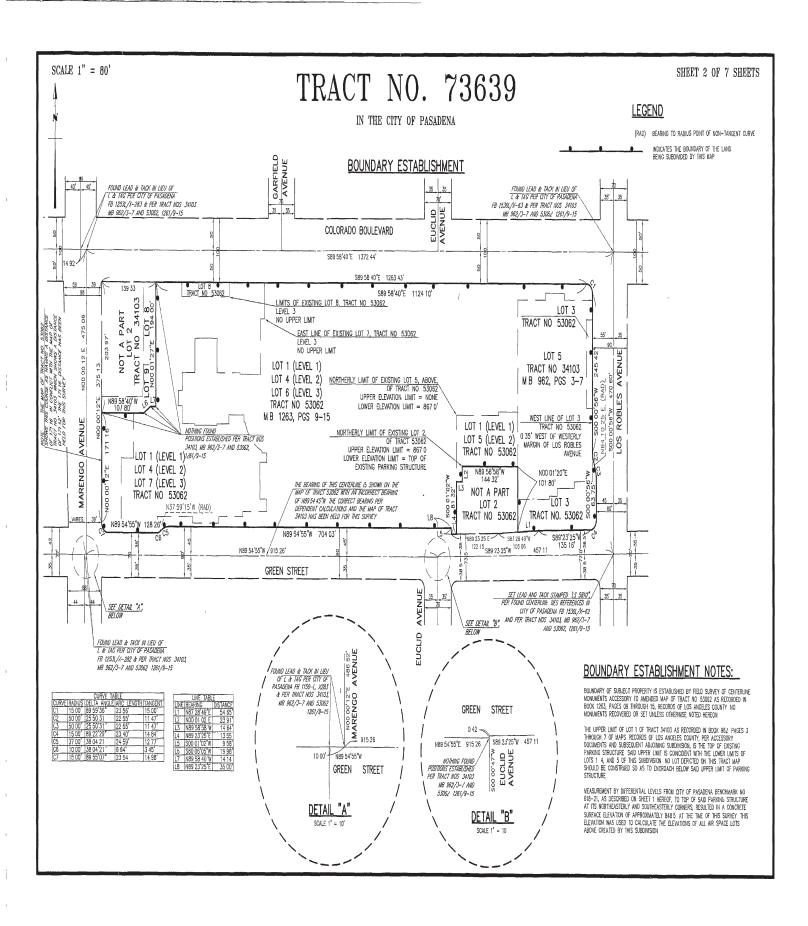
LOT 5 OF TRACT NO 34103, FILED IN BOOK 962, PAGES 3 THROUGH 7, INCLUSIVE, OF MAPS, AND LOTS 1, 3, 4 AND 6 OF TRACT NO 53062, FILED IN BOOK 1263, PAGES 9 THROUGH 15, INCLUSIVE, OF MAPS, BOTH IN THE CITY OF PASADENA, COUNTY OF LOS ANGELES, STATE OF CALIFORNIA, IN THE OFFICE OF THE COUNTY RECORDER OF SAID COUNTY

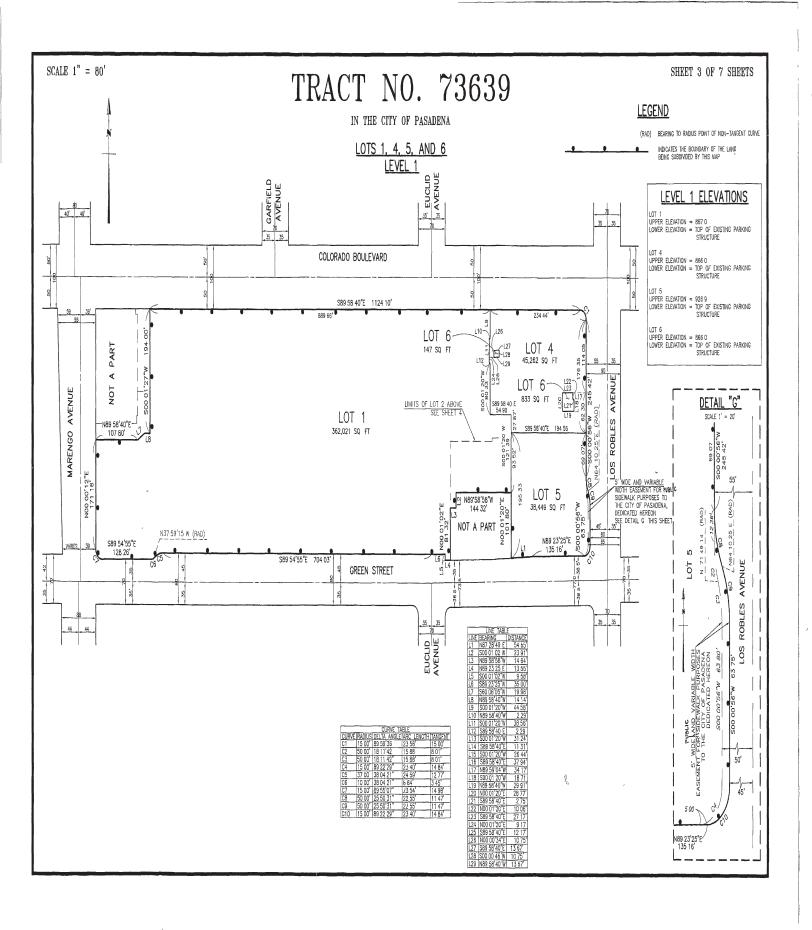
SURVEYOR'S STATEMENT. OWNER'S STATEMENT THIS MAP, WAS PREPARED 3/ ME OR UNDER MY DIRECTION AND IS BASED UPON A TRUE AND COMPLETE FIELD SURVEY BY ME OR UNDER MY DIRECTION IN SEPTEMBER 2016 IN CONFORMANCE WITH THE PEQUIREMENTS OF THE SUBDIVISION MAP ACT AND LOCAL ORDINANCE AT THE REQUEST OF CAPREC PASSO LLC IN MARCH, 2016 I HERBERY STATE HAIT THIS FINAL TRACT MAP SUBSTANTIALLY CORPORUS TO THE APPROVED OR CONDITIONALLY—APPROVED TENTATIVE MAP, THAT ALL MONUMENTS ARE OF THE CHARACTER AND OCCUPY THE POSITIONS INDICATED THAT THE MONUMENTS ARE SUFFICIENT TO ENABLE THE SURVEY TO BE RETRACED, AND THAT TIE NOTES FOR ALL CENTERINE MONUMENTS NOTED AS SET ARE ON FILE IN THE OFFICE OF THE CITY ENGINEER WE HEREBY STATE THAT WE ARE THE OWNERS OF OR ARE INTERESTED IN THE LANDS INCLUDED WITHIN THE SUBBUINSION SHOWN ON THIS MAP WITHIN THE DISTINCTIVE BERGER LINES, AND WE CONSENT TO THE PREPARATION AND FILM OF SAID WAY AND SUBBUINSION, AND ALSO SEPTION TO SPECIAL TO THE CITY OF PASHON HE EASTMENT OF TOPINGENALK PURPOSES SO DESIGNATED ON SAID MAP AND ALL USES INCIDENTAL THEREO? PUBLIC CAPREF PASEO LLC A DELAWARE LIMITED LIABILITY COMPANY, OWNER No 5810 F. S. OF CALLERY OF CALLE 5-8-17 MAMSI MARK H MILLER DATE VICE PRESIDENT BASIS OF BEARINGS CONSENT, JOINDER AND SUBORDINATION OF LENDER THE BEARING OF N 89 58 40 W FOR THE CENTERLINE OF COLORADO BOULEVARD AS SHOWN O MAP OF TRACT 34103 RECORDED IN BOOK 982, PAGES 3 THROUGH 7, INCLUSIVE, OF MAPS, RECORDS OF LOS ANGELES COUNTY, WAS TAKEN AS THE BASIS OF BEARINGS SHOWN ON THIS MAP THE UNDERSIONED, PARLEX 7 FINCO, LLC ('LENDER') IS THE BENEFICIARY OF THAT CERTAIN DEED OF TRUST, SECURITY AGREEMENT ASSIGNMENT OF LEASES AND FIXTURE FILING FROM CAPREF PASEO LLC, A DELAWARE LIMITED LIABILITY COMPANY, DATED AS OF JANUARY 22, 2016 AND RECORDED UNDER INSTRUMENT NO 20160083227 IN THE OFFICIAL RECORDS OF LOS ANGELES COUNTY, CALIFORNIA (AS SAME MAY HAVE BEEN AMENDED THE 'SECURITY INSTRUMENT') SECURITY INSTRUMENT SECURITY INSTRUMENT OF \$128,500 000 00 (THE "LOAN"), WHICH SECURITY INSTRUMENT ENCUMBERS, AMONG OTHER PROPERTY, THE PROPERTY SHOWN HEREON LENDER AS THE OWNER AND HOLDER OF THE SECURITY INSTRUMENT, HEREBY (I) JOINS IN AND GIVES ITS COSISENT TO THIS MAP OF TRACT NO 73539 IN THE CITY OF PASAGENA FOR SUBDIVISION PURPOSES (THIS REPLAT) AND (II) AGREES THAT THE SECURITY INSTRUMENT AND ALL OTHER LENS SECURITY INTERESTS AND DOCUMENTS SECURING THE LOAN ARE SUBDRINATE TO THE REPLAT. IN WITNESS WHEREOF, LENDER HAS CAUSED THIS CONSENT, JOINDER AND SUBDRINATION TO BE EXECUTED ON THE DATE OF ITS ACKNOWLEDGMENT APPEARING BELOW BENCHMARK. THE ELEVATIONS SHOWN ON THIS MEP ARE BASED ON CITY OF PASADENA BENCHMARK NO 618-21, A BOLT IN THE NORTH CURB OF UNION STREET, 20 FEET WEST OF THE WEST RIGHT OF WAY LINE OF EUCLID AVENUE HE OF HE WEST RIGHT OF PARTICULAR PENSAS FEET, DATUM = NGVD29, ADJUSTMENT UNKNOWN (CITY RECORDS FOR PARTICULAR POINT ESTABLISHMENT AND ADJUSTMENT DO NOT EXIST) SIGNATURE OMISSIONS: THE SIGNATURE OF THE PASADENA COMMUNITY DEVELOPMENT COMMISSION, AN ORIGINAL PART TO AN EASEMENT FOR PARKING, ACCESS VIEW UTILITY CONSTRUCTION, ENCROACHMENT SUPPORT CONSTRUCTION OF PEDESTRIAN BRIDGES, RESIDENTAL COMPONENT, LADOING DOCK, TRASH ROOM, RETAIL COMPONENT AND INCIDENTAL PURPOSES, AS DISCLOSED BY AMENDED AND RESTATED OFERATION, AND RECIPRICAL EASEMENT REGREEMENT RECORDED JUNE 19 2000, AS DOCUMENT NO 00-093768S OF OFFICIAL RECORDS RECORDS OF LOS ANGELES COUNTY HAS BEEN DMITTED UNDER THE PROVISIONS OF SECTION 66436 (a)(3)(a) OF THE SUBDIVISION MAP ACT, INSANUCH AS THEIR INTEREST IS SUCH THAT IT CANNOT RIPEN INTO FEE TITLE AND SAID SIGNATURE IS NOT REQUIRED BY THE CITY OF PASADENA PARLEX 7 FINCO LLC C A DELAWARE LIMITED LIABILITY COMPANY VThomas C Ruffing NAME Managing Director TITLE THE SIGNATURE OF FEDERATED WESTERN PROPERTIES INC. AN ORIGINAL PARTY TO AN EASEMENT FOR PARKING ACCESS VIEW UTILITY CONSTRUCTION, ENCROACHMENT SUPPORT CONSTRUCTION OF PEDESTRIAN BRIDGES, RESIDENTIAL COMPONENT, LOADING DOCK, TRASH ROOM, RETAIL COMPONENT AND INCIDENTAL PURPOSES, AS DISCLOSED BY AMENDED AND RESTAIDED OFFRATION AND RECIPROCAL EASEMENT AGREEMENT RECORDED JUME 19 2000. AS DOCUMENT NO 00937665 OF OFFICIAL RECORD, RECORDS OF LOS ANGELES COUNTY, HAS BEEN OMITTED UNDER THE PROVISIONS OF SECTION 66450 (6)(3)(A) OF THE SUBDIVISION MAP ACT INASMUCH AS THE INTEREST IS SUCH THAT IT CANNOT RIPEN INTO FEE TITLE AND SAID SIGNATURE IS NOT REQUIRED BY THE CITY OF PASADENA NOTARY ACKNOWLEDGMENT FOR OWNER A NOTARY PUBLIC OR OTHER OFFICER COMPLETING THIS CERTIFICATE VERIFIES ONLY THE IDENTITY OF THE INDIVIDUAL WHO SIGNED THE DOCUMENT TO WHICH THIS CERTIFICATE IS ATTACHED, AND NOT THE TRUTHFULNESS, ACCURACY, OR VALIDITY OF THAT DOCUMENT STATE OF TOWAS COUNTY OF TOWAS ON ADYIL S A NOTARY PUBLIC, PERSONALLY APPEARED MARK HITTER HO PROVED TO ME ON THE BASIS OF SATISFACTORY EMBELOE TO BE THE PERSON(S) WHOSE NAME(S) (S) ARE SUBSCRIBED TO THE WITHIN INSTRUMENT AND ACKNOMEDOED TO ME THAT HE HESPITER SIGNATURES (S) ON THE INSTRUMENT, THE RUHHORZED CAPACITY(ES). AND THAT BY THE PRESON(S) OF ARE STRUMENT, THE PERSON(S) OR THE STRUMENT TOWARD OF A HE ENTITY UPON BEHALF OF WHICH THE PERSON(S) OF PERSONS WHOSE IN STRUMENT THE PERSON(S) OR PERSONS WHOSE THE LAWS OF THE STATE OF TOWARD THE FORECOING PARAGRAFTH STRUE AND CORRECT WITHOUT WITHOUT STRUMENT THE PERSON OF THE STATE OF TOWARD STRUMENT THE STATE OF TOWARD STRUMENT THE PERSON OF THE STATE OF THE STATE OF TOWARD STRUMENT THE PERSON OF THE STATE OF THE STATE OF THE STATE OF T CITY ENGINEER'S STATEMENT I HEREBY CERTIFY THAT I HAVE EXAMINED THIS MAP THAT IT CONFORMS SUBSTANTIALLY TO THE TENTATIVE MAP AND ALL APPROVED ALTERATIONS THEREOF THAT ALL PROVISIONS OF THE SUBDIVISION OFONDANCES OF THE CITY OF PASADENA APPLICABLE AT THE TIME OF APPROVAL OF THE TENTATIVE MAP HAVE BEEN COMPLED WITH THAT ALL PROVISIONS OF THE SUBDIVISION MAP ACT SECTION B6442(0/LV)2 AND (3) HAVE BEEN COMPLED WITH, AND THAT I AM SATISFIED THAT THIS MAP IS TECHNICALLY CORRECT WITH RESPECT TO CITY RECORDS M KRIS MARKARIAN RCE 57442 CITY ENGINEER CITY OF PASADENA REGISTRATION EXPIRES 12-31-2017 DATE % No C57442 Exp 12/31/2017/*/ CIVIL OF CAUTORIT CITY SURVEYOR'S STATEMENT NOTARY ACKNOWLEDGMENT FOR LENDER I HEREBY CERTIFY THAT I HAVE EXAMINED THIS MAP THAT IT COMPLIES WITH ALL PROVISIONS OF STATE LAW APPLICABLE AT THE TIME OF APPROVAL OF THE TENTATIVE MAP AND THAT I AM SATISFIED THAT THIS MAP IS TECHNICALLY CORRECT IN ALL RESPECTS NOT CERTIFIED TO BY THE CITY ENGINEER A NOTARY PUBLIC OR OTHER OFFICER COMPLETING THIS CERTIFICATE VERIFIES ONLY THE IDENTITY OF THE INDIVIDUAL WHO SIGNED THE DOCUMENT TO WHICH THIS CERTIFICATE IS ATTACHED AND NOT THE TRUTHFULNESS ACCURACY, OR VALIDITY OF THAT DOCUMENT CITY ENGINEER ROBERT N MIM MACK ACTING CITY SURVEYOR PLS 5314, LICENSE EXPIRES 12/31/2017 DATE STATE OF NEW OKK. COUNTY OF URBIDAY. ON THE PUBLIC PERSONALY APPEARSON THE ACCOUNTY OF URBIDAY. ON THE PUBLIC PERSONALY APPEARSON THE ACCOUNTY OF THE PERSON(S) WHOSE WARE(S) SARE SUBSCRIED TO THE WITHIN INSTRUMENT AND ACKNOWLEDGED TO ME THAT BY MARKEY THEY REVENUE OAPACITY(ES) AND THAT BY SHEY, THEY REVENUE OAPACITY(ES) AND THAT BY SHEY, THER SIGNATURE(S) ON THE INSTRUMENT, THE PERSON(S) OR THE ENTITY UPON BEHALF OF WHICH THEY PERSON(S) ACTED, EXECUTED THE INSTRUMENT 05-04-17 No 5314 EXP 12/31/17 CITY CLERK'S CERTIFICATE THE PERSON(S) ACTED, EXECUTED THE INSTRUMENT I CERTIFY UNDER PERSON(S) ACTED, EXECUTED THE INSTRUMENT I THE FOREGOING PARAGRAPH IS TRUE AND CORRECT WITNESS MY HAVE SHOWN AND COMPACT OF BUSINESS IS IN NOTICE OR THE STATE OF PUBLISHES IS IN NOTICE OR COMPACT OR THE STATE OF BUSINESS IS IN NOTICE OR COMPACT OR COUNTY OWNERS September 20, 2019 OCCUPANT OF THE STATE OF BUSINESS IS IN NOTICE OR COUNTY OCCUPANT OF THE STATE OF BUSINESS IS IN NOTICE OR COUNTY OCCUPANT OF THE STATE OF THE S I HEREBY CERTIFY THAT THE CITY COUNCIL OF THE CITY OF PASADENA BY RESOLUTION NO PASSED ON THE DAY OF 20 APPROVED THIS MAP AND ACCEPTED ON BEHALF OF THE PUBLIC THE EASEMENT DEDICATION FOR SIDEMALK PURPOSES SO DESIGNATED ON SAID MAP PUBLIC DATE MARK JOMSKY, CITY CLERK I HEREBY CERTIFY THAT SECURITY IN THE AMOUNT OF \$ HAS BEEN FILED WITH THE EXECUTIVE OFFICER, BOARD OF SUPERVISORS OF THE COUNTY OF LOS ANGELES AS SECURITY FOR THE PAYMENT OF TAXES AND SPECIAL ASSESSMENTS COLLECTED AS TAXES ON THE LAND SHOWN ON MAP OF TRACT NO 73593 AS REQUIRED BY LAW I HEREBY CERTIFY THAT ALL CERTIFICATES HAVE BEEN FILED AND DEPOSITS HAVE BEEN MADE THAT ARE REQUIRED UNDER THE PROVISIONS OF SECTIONS 66492 AND 66493 OF THE SUBDIVISION MAP ACT EXECUTIVE OFFICER, BOARD OF SUPERVISORS OF THE COUNTY OF LOS ANGELES STATE OF CALIFORNIA EXECUTIVE OFFICER, BOARD OF SUPERVISORS OF THE COUNTY OF LOS ANGELES STATE OF CALIFORNIA

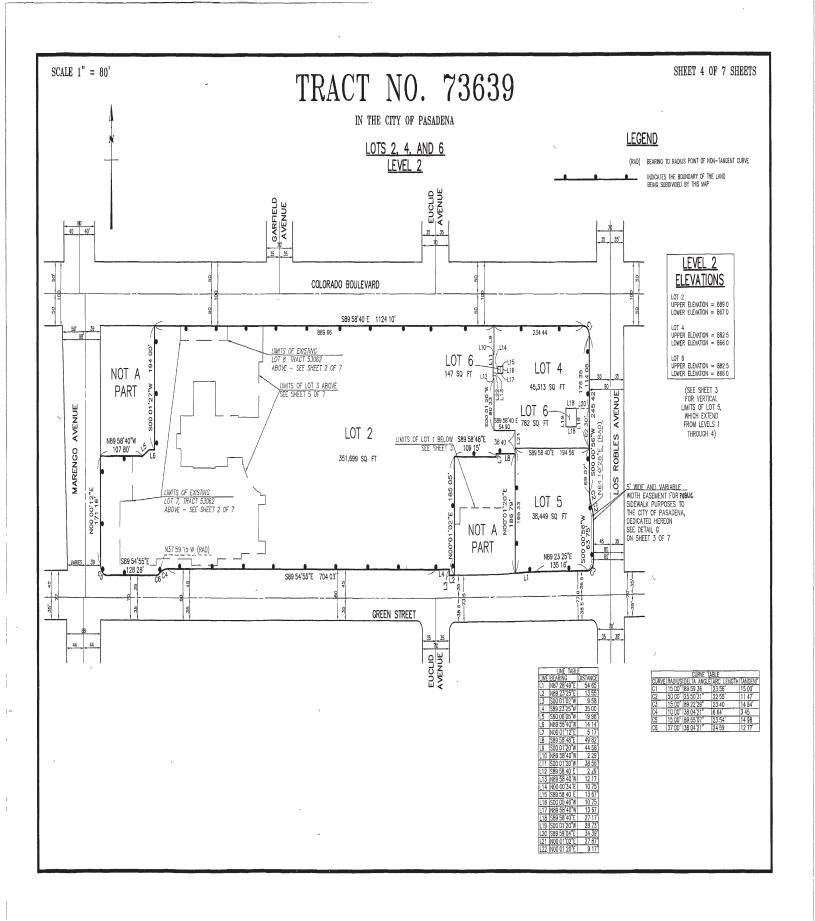
DATE ____

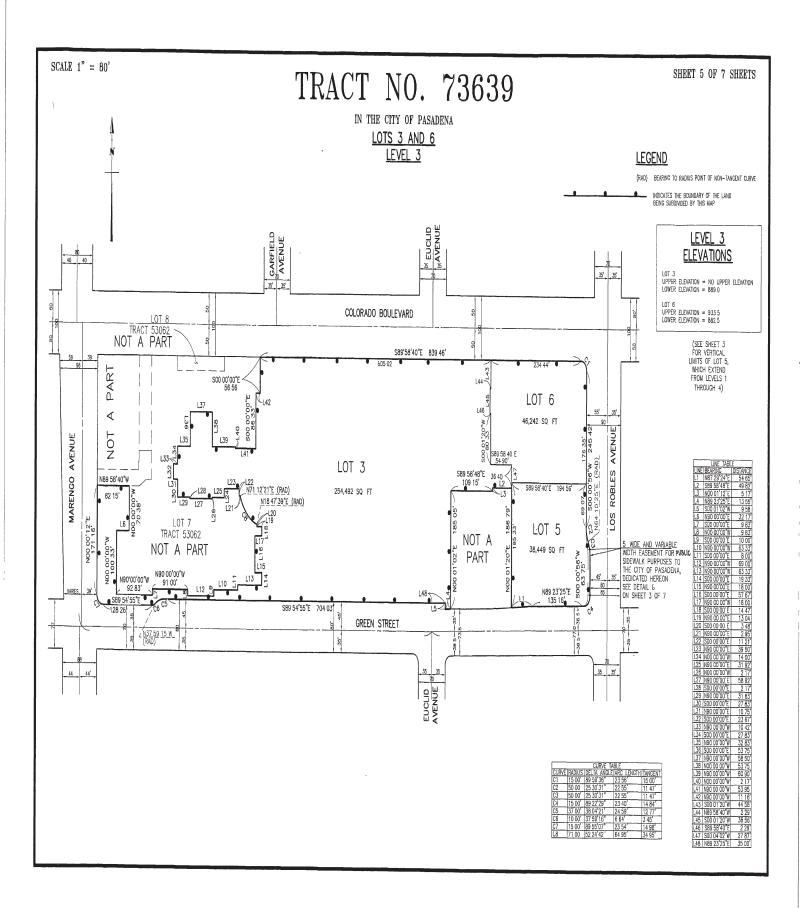
DATE _

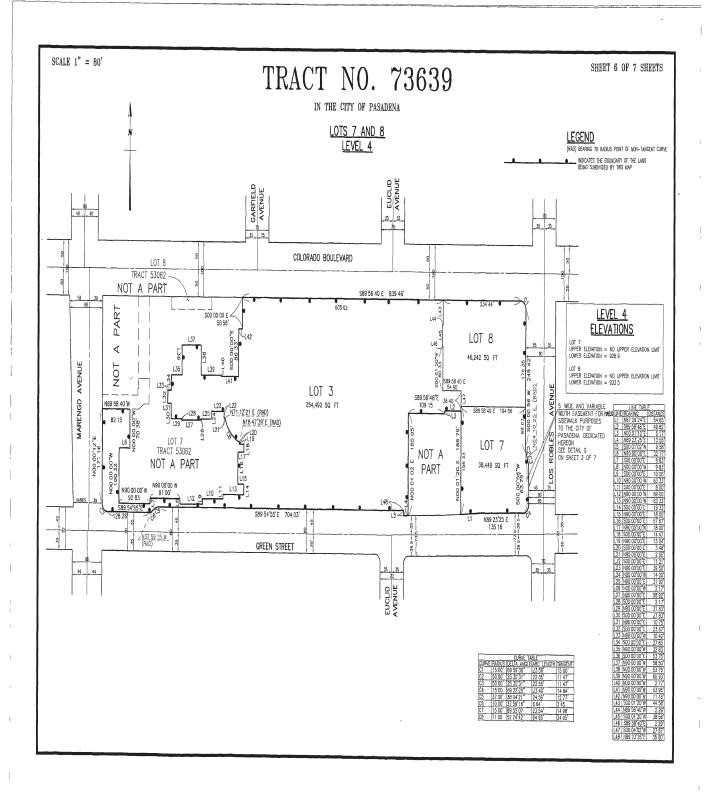
DEPUTY











SCALE 1" = 150'

TRACT NO. 73639

SHEET 7 OF 7 SHEETS

IN THE CITY OF PASADENA

