Rodriguez, Jane

From:

Tyler, Sid

Sent:

Thursday, September 22, 2005 3:35 PM

To:

Rodriguez, Jane

Subject: Notice of Decision, 635-647 So. Lake Ave., 9/13/05

Jane: Will you please agendize for the next Council meeting the above Notice of Decision, for consideration of a possible call-up for review. Thank you.


Sid Tyler City Councilmember, District 7 Pasadena, Ca. (626) 395-9515

OITY OF PASABENA


705 SEP 22 P5:10




635 – 647 South Lake Ave. – Liquid Amber Tree








635 – 647 South Lake Ave. – Liquid Amber Tree







635 – 647 South Lake Ave. – Liquid Amber Tree





PLANNING & DEVELOPMENT DEPARTMENT

September 13, 2005

Michael Hajar 277 Pleasant Street #204 Pasadena, CA 91101 Fax [626-577-6014] E-mail [cdlllc@aol.com]

NOTICE OF DECISION

635-647 South Lake Avenue Chateau de Lis Condominium Project Application for Consolidated Design Review—Case No. PLN2004-00497

Demolition of Seven Units and Garage Structures on Two Lots; Construction of 12 Townhouse-Style Residential Units (RM32 City of Gardens Zoning District) Council District No. 7

Dear Mr. Hajar:

On September 12, 2005, at a public hearing in the Pasadena Conference Center, the Design Commission reviewed an application for Consolidated Design Review for the demolition of seven units and construction of a 12-unit condominium flanking a main garden at 635-647 S. Lake Avenue. The revised application consists of project plans, elevations, photographs and material samples submitted on August 26, 2005. In accordance with Section 17.61.030 of the *Pasadena Municipal Code*, the Commission:

Environmental Determination

- Found that the proposed project is consistent with the General Plan designation, with the General Plan goals and policies for the site, and with the applicable zoning designation and regulations; and that the project site has no value as habitat for endangered or threatened species, and can be served by utilities and public services.
- 2. Found that approval of the project will not result in any significant effects relating to traffic, noise, air quality or water quality.
- 3. Acknowledged that none of the buildings on the property meet the criteria for designation as landmarks, historic monuments, or for listing in the California or National Registers.
- 4. Concluded, therefore, that the project is categorically exempt from the California Environmental Quality Act under §15332, (Class 32) "in-fill development projects."

Findings under Tree Protection Ordinance (Ch. 8.52 P.M.C.)

Acknowledged that none of the trees identified for removal on the project site qualify as native, landmark, or specimen trees and are therefore, exempt from the findings for tree removal.

Findings of Consolidated Design Approval

- Found that the design of the project complies with the City-wide Design Principles in the Land-use Element of the General Plan; City of Gardens Architectural Standards, and the Design Guidelines for Windows in Multi-unit Residential Projects and includes:
 - a. <u>highly visible and distinctively unique street elevations (Citywide Design Criteria, residential street environment);</u>
 - b. <u>visual appeal</u> and a <u>domestic scale</u> for the enjoyment of its inhabitants (*Citywide Design Criteria, residential dwelling design*);
 - c. rich visual detail and a craftsmanship feature constructed with unusual skill and care (ornamental metalwork on front fence and gate) (Pasadena Design Qualities, building design; City of Gardens section S.1);
 - d. at least two "Pasadena" building elements with local references (the crafted ironwork, the garden gazebo, and water gardens) (City of Gardens section S.2).
 - e. Outdoor Rooms: A site should have places amenable to outdoor activity and use. Human Occupation: A site should include amenities for comfortable social interaction. (Courtyard is accessible to all residents). Citywide Design Criteria.
 - f. Neighborly Streets: A residential street should be a sociable place that offers a sense of security, with a layered transition from dwelling to street. (Building entrances and orientation toward street. Public views into courtyard).
- 2. Based on these findings **approved** the revised design with the condition that the roofing material consist of the previously proposed combination slate tile roof.

Commission Statement

Commission is disappointed that the applicant did not follow the Commission's recommendation to retain a significant non-protected tree on the site.

Effective Date • Appeals• Call for Review

This decision becomes effective on Friday, **September 23, 2005**. Before the effective date, the City Council or Design Commission may call for review of this decision. If the City Council or Design Commission calls for a review of your application, the staff decision becomes void, and the application will be considered as a new item. In addition, you or any person affected by this decision may appeal this decision to the City Council **before the effective date** by filing an application for an appeal in writing with

NOTICE OF DECISION – CONSOLIDATED DESIGN APPROVAL w/ conditions 635-647 S. Lake Avenue

the City Clerk (6th floor, 117 E. Colorado Boulevard) with a fee equal to 65% of the original application. Appeals must cite a reason for objecting to a decision. Please note that appeals and calls for review are held as *de novo* hearings, meaning that the lower decision is set aside and the entire application is reviewed as a new proposal.

This approval expires **two** years from the effective date. The approval may be renewed for a one additional year by filing a written request with the Planning Director prior to the expiration date (along with the fee for renewal of an approval). Any **changes to the approved final design** for the project should be submitted to City staff for review and approval. Minor changes, that are consistent with the intent of the approved design, may be approved by City staff. Major changes, involving substantial deviations in the project's approved design or conditions of approval, require a separate application. As many as two applications for major changes to the project—including the conditions of approval—may be filed during a calendar year. Major changes may be approved only if there are findings of changed circumstances that justify revisions.

Please contact me if you have any questions or concerns about this decision.

Sincerely,

Vincent Gonzalez

Senior Planner, Design and Historic Preservation Section

T 626.744.6750 F 626.396.8588 E vgonzalez@cityofpasadena.net

Address File; Chron File; Tidemark; Design Commission; City Clerk; City Council; City Manager; Director of Planning & Development; Aram Alajajian, F 818.551.1613

REVISED STAFF REPORT

TO:

Design Commission

FROM:

Richard J. Bruckner, Director, Planning & Development Department

SUBJECT:

Application for Consolidated Design Approval 635-647 South Lake Avenue (Château De Lis)

Case #PLN 2004-00497

Council District 7

DATE:

Meeting of September 12, 2005 (Continued from July 11, 2005)

RECOMMENDATION:

The staff recommends that the Commission:

Environmental Determination

- 1. Find that the proposed project is consistent with the General Plan designation, with the General Plan goals and policies for the site, and with the applicable zoning designation and regulations; and that the project site has no value as habitat for endangered or threatened species, and can be served by utilities and public services.
- 2. Find that approval of the project will not result in any significant effects relating to traffic, noise, air quality or water quality.
- 3. Acknowledge that none of the buildings on the property meet the criteria for designation as landmarks, historic monuments, or for listing in the California or National Registers.
- 4. Conclude, therefore, that the project is categorically exempt from the California Environmental Quality Act under §15332, (Class 32) "in-fill development projects."

Findings under Tree Protection Ordinance (Ch. 8.52 P.M.C.)

Acknowledge that none of the trees identified for removal on the project site qualify as native, landmark, or specimen trees and are therefore, exempt from the findings for tree removal.

Findings of Consolidated Design Approval

- Find that the design of the project complies with the City-wide Design Principles in the Landuse Element of the General Plan; City of Gardens Architectural Standards, and the Design Guidelines for Windows in Multi-unit Residential Projects and includes:
 - a. <u>highly visible and distinctively unique street elevations (</u>Citywide Design Criteria, residential street environment);
 - b. <u>visual appeal</u> and a <u>domestic scale</u> for the enjoyment of its inhabitants (*Citywide Design Criteria, residential dwelling design*);
 - c. <u>rich visual detail</u> and a <u>craftsmanship feature</u> constructed with unusual skill and care (ornamental metalwork on front fence and gate) (*Pasadena Design Qualities, building design; City of Gardens section S.1*);
 - d. at least two "Pasadena" building elements with local references (the crafted ironwork, the garden gazebo, and water gardens) (City of Gardens section S.2).
 - e. <u>Outdoor Rooms</u>: A site should have places amenable to outdoor activity and use. Human Occupation: A site should include amenities for comfortable social interaction. (Courtyard is accessible to all residents). *Citywide Design Criteria*.

- f. <u>Neighborly Streets</u>: A residential street should be a sociable place that offers a sense of security, with a layered transition from dwelling to street. (Building entrances and orientation toward street. Public views into courtyard).
- 2. Based on these findings approve the revised consolidated Design Review as submitted.

STAFF RECOMMENDATION

Coordinate with the adjoining property owner to remove the Eucalyptus globulus along the west property line and replace with four to five 36-inch box California Sycamore trees to match the existing landscape, or others as agreed upon by the tree owners. A progress report of this request shall be submitted to staff during building plan check.

BACKGROUND

The application received Preliminary Plan Check approval with corrections from the Current Planning Section on September 17, 2003. The Department of Transportation reviewed and accepted the traffic and parking analysis prepared by Linscott, Law & Greenspan Engineers on November 22, 2004. The traffic and parking analysis revealed no significant traffic impacts are generated from this project (see *Attachment C*). A Predevelopment Plan Review meeting was held with the development team and City staff on January 17, 2004. In addition, a Vested Tentative Tract Map was approved on March 9, 2005.

Staff worked extensively with the applicant and his architect to simplify the design. The staff of the Design and Historic Preservation Section approved with conditions toward this direction, the application for Consolidated Design Review on February 4, 2005. The Design Commission, on February 14, 2005, called for review the application for concept design.

The Design Commission, on February 28, 2005, at a public meeting held in the Pasadena Conference Center, reviewed and continued the project after citing several concerns. Since the Commission's last review on June 6, 2005, the applicant modified the design to address these concerns identified in the following table. Interim advisory reviews of the project with the Design Commission were also held on **seven** occasions to evaluate the progress of the revised project design (see *Attachment A* at the conclusion of this report).

DEVELOPMENT TEAM

Developer: Michael Hajar

<u>Architect</u>: Alajajian Marcoosi, Architects Landscdape Architect: Famous Garden, Inc.

CODE COMPLIANCE

The project is compliant with the newly adopted Zoning Code, effective 2/26/2005.

Zone: RM-32

Lot Size: 19,473 SF

Setback: Front yard—20'-0" Side yard—3'-8" to 7'-8" Rear yard—5'-0" to 6'-6" Allowable Height: 60% of the site permits 24'-0" and rear 40% permits 36'-0"

Unit Size: 1,891 SF to 2,456 SF

Unit Type: 12-Units; Eight 3-bedroom; Four 2-bedroom; 3-1/2 baths each

Private elevator in half of the units

Parking Type: Semi-subterranean 24-spaces plus 1-guest space Total Garden Area Provided: 6,311 SF (6,231 SF required)

STAFF EVALUATION

<u>Surroundings</u>

The 0.45-acre site is located along South Lake Avenue, south of California Boulevard. Existing land uses include retail uses to the north, multi-family and single family residential uses to the south, east, and west. The buildings in the surrounding area are eclectic and there is no dominant architectural style. A retail commercial building is located immediately to the north of the site. A two-story Craftsman Style building (to be demolished) is located to the south. The replacement project is a five-unit Spanish Revival two-story condominium. Directly across the street are three-story apartment buildings. The proposed design is in scale with the majority of the block including the existing three-story apartment building across the street.

Architecture

French Renaissance Revival (Second Empire) architectural detailing.

Siting and Orientation

As required by code, the proposed building has a 20-foot front setback similar to the existing buildings in the area. The building also maintains a side yard setback ranging from 3'-8" to 7'-8", and a rear yard setback ranging from 5'-0" to 6'-6." These setbacks are appropriate to the character of this setting and allow the residents a greater sense of privacy than the zero setback permitted for side and rear yards. Pedestrian access occurs from the main garden and perimeter walkways. All units have private street-facing balconies and/or courtyard entrances.

The subterranean parking level is developed to the northerly and southerly property lines of the site, while maintaining a 5' setback along the rear yard and a 20' setback along South Lake Avenue, allowing for the installation of at-grade plant material. A single lane driveway allows access into the 25-space subterranean parking garage from the southerly most edge of the site along South Lake Avenue.

Height, Massing and Modulation

The height and massing of the building complies with the intent of the City of Gardens Ordinance. In particular, the building volume along the west elevation (rear yard) is setback from the property line, is modulated with seven bays, and detailed with windows and two residential entrances. The elevation is primarily two-stories tall and bracketed at each end of the building with a three-story module. This approach visually mediates the appearance of a three-story volume across the entire length of the building.

Solid-to-Void Relationships

The arrangement and proportion of window and door openings enhance the level of articulation and detail of the building. The windows allow for a high degree of transparency throughout the project; in addition, the window openings are expansive within the courtyard elevations. Staff believes this degree of articulation contributes depth and shadow to the wall surfaces.

Materials

Finish materials include high quality aluminum-clad wood windows, brick cladding, steel trowel cement plaster wall surfaces, flat-slate roof tiles, and decorative cast concrete trim.

Landscaping

The landscaped courtyard is detailed as a viewing garden with contemplative seating areas including a garden gazebo, meandering paths, metal arbor, water-cascade and pond. Two 24-inch box ornamental pears are planted within tree wells, allowing the trees to fully mature.

Tree Removal

At the request of City staff, an arborist report and opinion statement was submitted on January 27, 2005 to evaluate the impact of the new development on two existing non-protected trees, an American Sweetgum, located within the front yard; and a Blue Gum straddling the west property line (see attachment, Arborist Report). As designed, the new development will encroach within three feet of the tree trunk of the American Sweetgum within the front yard. Major root loss is unavoidable and will likely lead too structural instability and health problems. The arborist recommends removal of the tree and replacement with new trees of appropriate species. The landscape design proposes four 24" box Jacaranda trees to be planted within the 20-front setback. The replacement canopy volume will meet or exceed the canopy volume of the tree to be removed in approximately five to ten years.

Due to the declining health of the Blue Gum, the arborist report recommends removal of the tree (see Recommendation (b) at the conclusion of the arborist report—Attachment D).

CONCLUSION

Staff believes that the project successfully addresses concerns raised by the Design Commission at the June 6, 2005 meeting and subsequent meetings with the applicant. Staff finds that the proposed design has architectural features that add visual interest along the street frontage. The variety of balconies and terraces provide pleasant amenities for the residents and exhibit a good solid to void relationship. The modulation of the building, both horizontally and vertically is effective at breaking down the massing of the building. The architect has made a conscious effort to use high-quality materials and finishes. The project complies with density and height requirements for the area and is consistent with several Design Principles and Criteria in the General Plan. The staff, therefore, recommends approval of the revised project as submitted.

Respectfully submitted,

Richard J. Bruckner, Director

Planning and Development Department

Prepared by:

Vincent Gonzalez, Senior Planner Design & Historic Preservation Section

Reviewed by:

Jeff Cronup Principal Planner

John Poindexter, Planning Division Manager

W/Design-HP/2005 Staff Reports/City of Gardens/Lake_S635_082205_cons_sr.doc

Attachments:

- A. Design Commission Comments
- B. Revised Plans and Elevations
- C. Department of Transportation Acceptance Letter Dated November 22, 2004
- D. Arborist Report (dated January 27, 2005)

ATTACHMENT A

Design Commission Comments February 28, 2005	Response To Comments March 14, 2005
Articulate a true mansard roof (possibly by lowering the plate-line) to engage the windows to create interior dormers. Consider changing the style of roof and material i.e., barrel tile.	Changed roof style and material.
Rearticulate front entrance and consider removing the roof at the entry gate.	Redesigned entry gate as well as front elevation.
Reduce the overall height and integrate the chimneys with the architecture.	Reduced height of chimneys and changed style to simplify and harmonize with architecture.
Introduce more smooth plaster wall surfaces.	Done.
Reduce the use of stone. The application of stone should be limited to accent uses.	Considered and eliminated the use of stone altogether, and replaced with brick accents. Reduced overall quantity used as well.
Explore the viability of modifying the building footprint to retain the Liquid Amber in the front yard.	Explored, and determined it to not be viable. Retaining the Liquid Amber will be detrimental to the front units and overall project design.
Introduce horizontal detailing verses vertical articulation along the three-story building volumes.	Done.
Use true quoins (staggered) on corners where the building walls are modulated; no quoins elsewhere.	Removed quoins completely.

Additional Design Commission Comments March 14, 2005	Response to Comments March 28, 2005					
Create more informality.	Changed design to reflect more informality.					
Emphasize the main entrances (the street facing entry doors appear too small).	Changed design. Entry doors are emphasized by cast stone element.					
GFRC quoins should be upgraded to lime stone or other natural stone.	Removed completely.					
Study the adequacy of the water depth in the ponds and cascade to insure proper water recirculation.	Consulted with landscape architect, who determined that depth of the ponds is adequate to achieve proper water circulation.					

Design Commission Comments March 28, 2005 Spanish Colonial Architectural Solution	Response To Comments April 11, 2005
RECOMMENDATIONS: Granada Building Model (appropriate scale); Wallace Neff; Myron Hunt; Image board for reference.	Returned to French Renaissance Revival style
Select an architectural direction	
Move mass forward – pursue deviations from the zoning code.	
Lacks transition between neighborhood and commercial.	
Increase pitch in roof (appears thin)	
Tree in front setback should remain.	
Introduce a base element. Unify the entire elevation with a base/middle/top.	
Too much wall surface	
Break up symmetry of street facing elevation.	
Awkward solid-to-void opening, particularly the elliptical windows.	,
Gate is to articulate for architectural style.	

Additional Design Commission Comments April 11, 2005	Response to Comments May 23, 2005
Incorporate full mansard roof along the second floor.	Full mansard roof incorporated along second floor.
The massing of the tree brick modules appear too tall. Consider lowering height of the brick.	The applicant retained the full brick application.
Consider retaining the Liquid Amber in the front yard.	Would render the project unfeasible.
Consider moving the mass of the third floor forward to provide an increased step back.	Would require a variance.

Additional Design Commission Comments May 23, 2005	Response to Comments June 6, 2005
Create more informality.	Changed design to reflect more informality.
Emphasize the main entrances (the street facing entry doors appear too small).	Changed design. Entry doors are emphasized by cast stone element.
GFRC quoins should be upgraded to lime stone or other natural stone.	Removed completely.
Study the adequacy of the water depth in the ponds and cascade to insure proper water recirculation.	Consulted with landscape architect, who determined that depth of the ponds is adequate to achieve proper water circulation.

Additional Design Commission Comments June 6, 2005	Response to Comments September 12, 2005
Incorporate full mansard roof along street facing elevations.	A full mansard roof and dormer windows incorporated at the second story street facing elevation.
Restudy three-brick modules along the north and south building elevations. Consider lowering the height of the brick application.	All brick is omitted from the building elevations.
Brick placement appears arbitrary. Brick should be used only where needed (all elevations).	
The faux chimney at the stairwell (north and south elevations) appears to thin.	The chimney is redesigned with wider proportions.
Articulate the stair towers to minimize the mass of this wall plane (north and south elevations).	A full mansard roof at third floor, a belt course between the second and third floor plate-line, and a cornice-line (bulk-head) at ground floor articulate the stair towers.



DEPARTMENT OF TRANSPORTATION

November 22, 2004

Ms. Clare M. Look-Jaeger, P.E. Linscott, Law & Greenspan Engineers 234 East Colorado Boulevard Pasadena, California 91101

CASE: Chateau de Lis Condominium Project

635 South Lake Avenue

Dear Clare:

CC:

This letter is to inform you that the Department of Transportation has reviewed and accepted your findings for the project located at 635 South Lake Avenue contained in an e-mail sent November 17, 2004. The site is currently developed with seven dwelling units. The proposed project will add five units to the site. No significant changes to ingress/egress are proposed, and no improvements to pedestrian, transit, or bicycle facilities are recommended. In concurrence with your professional opinion, a full traffic study is not needed for the project.

Per your findings, the proposed addition of five dwelling units will add a nominal amount of traffic to the area, including four AM and four PM peak hour trips. In accordance to the City's established ADT impact thresholds for street segments, an increase in ADT due to the Project of 0.0% - 2.4% requires staff review and conditions as appropriate traffic mitigation. Thus, the Project will be conditioned to pay \$5,000 traffic mitigation as part of the neighborhood traffic management program prior to the issuance of a building permit.

This acceptance is based on the project scope contained in the Predevelopment Plan Review application dated January 6, 2004. Any additional changes to the project scope during the approval process may require additional traffic analysis. Should you have any questions or for more information, please contact me at (626) 744-7208.

Sincerely,

ERIC C. SHEN, P.E.

Transportation Planning & Development Manager

Manag

Joyce Y. Amerson, Director of Transportation Norman Baculinao, Traffic Engineering Manager John Orolfo, Engineer, Department of Public Works Michael Huntley, Department of Planning & Development

221 East Walnut Street • Suite 210 • Pasadena, CA 91101 www.cityofpasadena.net/trans

CRAIG CROTTY ARBOR CULTURE

P.O. Box 246 Verdugo City, CA 91046 Tel. 818 957-8824 Fax 818 957-8834 Cell 818 636-4917

January 27, 2005

To: Mr. Michael Hajar

Chateau De Lis, LLC 277 Pleasant St., #204 Pasadena, CA 91101 Tel, 626 577-6065

Re:

Chateau De Lis, Condos

647 South Lake Ave.. Pasadena

Subject: 1) West Neighbor's Eucalyptus

2) Frontyard Liquidambar

1) Blue Gum, Eucalyptus globulus

Assignment: I was asked to identify and evaluate a Eucalyptus tree located near the west property line of 647 South Lake Avenue, Pasadena.

Observations: A very large, two-trunk Blue Gum, *Eucalyptus globulus*, is located on or very near the west property boundary of 647 South Lake Ave. This tree is in a non-irrigated and un-maintained landscape setting. The upper crown has significant dead branches. Evidence of significant damage from insects was observed, Eucalyptus Longhorned Borer and Tortoise Beetle (see Field Data Sheet).

The tree is situated near targets of frequent human-use areas and property. Proposed construction of condominium units with subterranean parking are to be placed within the tree dripline, close to the trunk.

Discussion: This tree is in poor condition. It is in poor health due to extended drought and insect invasion. It is a severe risk tree due to condition and location near targets. It is not on the list of City-protected species.

The tree may be wholly owned by the neighbor to the west, or jointly owned with property owners at 647 South Lake.

Proposed excavation for subterranean parking would certainly impact tree roots in a negative manner, causing destabilization of tree structure (possibly causing catastrophic failure) and degrading health (possibly killing the tree).

Since this tree is currently in poor condition, obviously un-maintained, a heightened risk to nearby persons and property, not a City-protected species, and in conflict with proposed construction, a good solution would be to remove and replace this tree with new tree of appropriate species.

If the tree is approved for removal and replacement by the City of Pasadena, written permission of any and all owners of the tree is necessary prior to removal.

Recommendation: Remove and replace this Blue Gum tree with new trees. Replacement trees could be offered to the tree owner on the west adjoining property. Appropriate replacements could include four to five 36-inches-box California Sycamore trees to match existing landscape, or others as agreed upon by the tree owners.

2) American Sweetgum, Liquidambar styraciflua

Assignment: I was to evaluate impact of proposed construction on the health and structure of a Liquidambar tree located in the front yard at 635 South Lake Avenue in Pasadena.

Observation and Discussion: A mature, large stature Sweetgum tree, *Liquidambar styraciflua*, is located in the front.yard setback of a proposed condominium project (see Field Data Sheet for individual characteristics). Evidently, excavation for subterranean parking will occur 20 feet west of the City sidewalk. The approximate center of the tree trunk is 17 feet west of the sidewalk. Thus, construction will be placed within three feet of the tree trunk on the west side.

This Liquidambar will sustain major root loss due to proposed construction. Large structural roots will be cut. Wounds on large roots located near the base of the tree, structural roots, will open routes of decay that can undermine structural stability. Disease organisms are invited to enter through root wounding. The wounds to roots created at this distance from the trunk are likely to lead to structure and health problems.

Recommendation: If construction is approved as proposed, this tree should be removed and replaced with new tree of appropriate species for allowed growing space.

Craig Crotty, Consulting Arborist

Supplemental Information:

Two Field Data Sheets Photos A and B

Craig Crotty, Consulting Arborist

January 27, 2005

WILL SUULT LAKE

CRAIG ROTTY. CONSULTING AR PRIST Pasadena

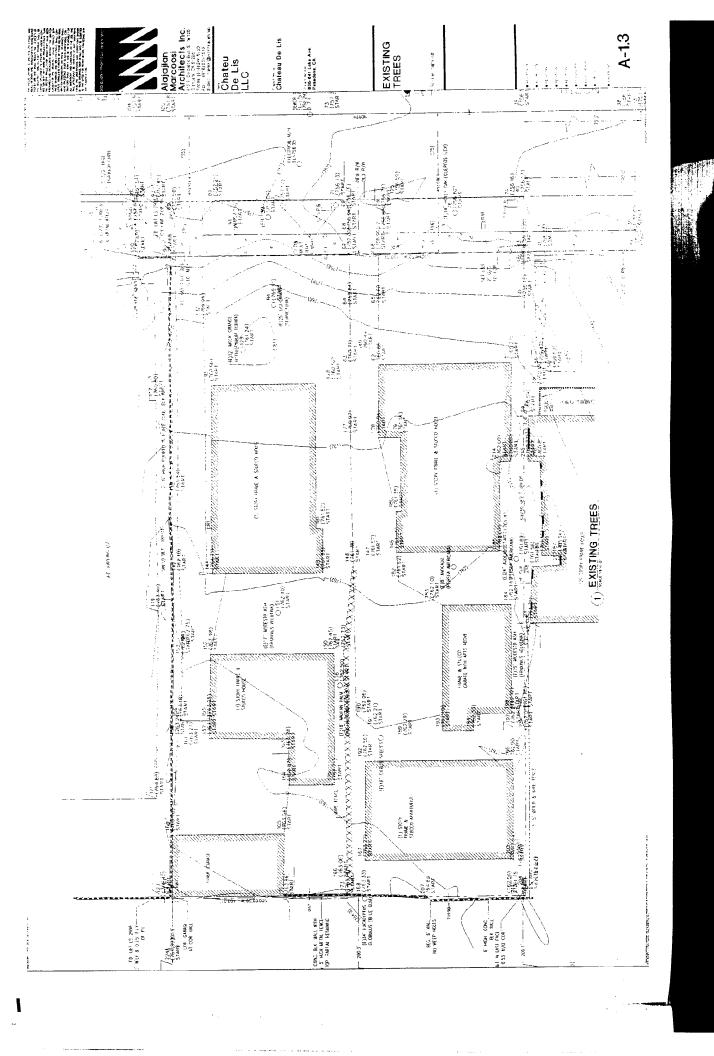
FIELD DATA SHEETS / VISUAL INSPECTION FROM GRADE

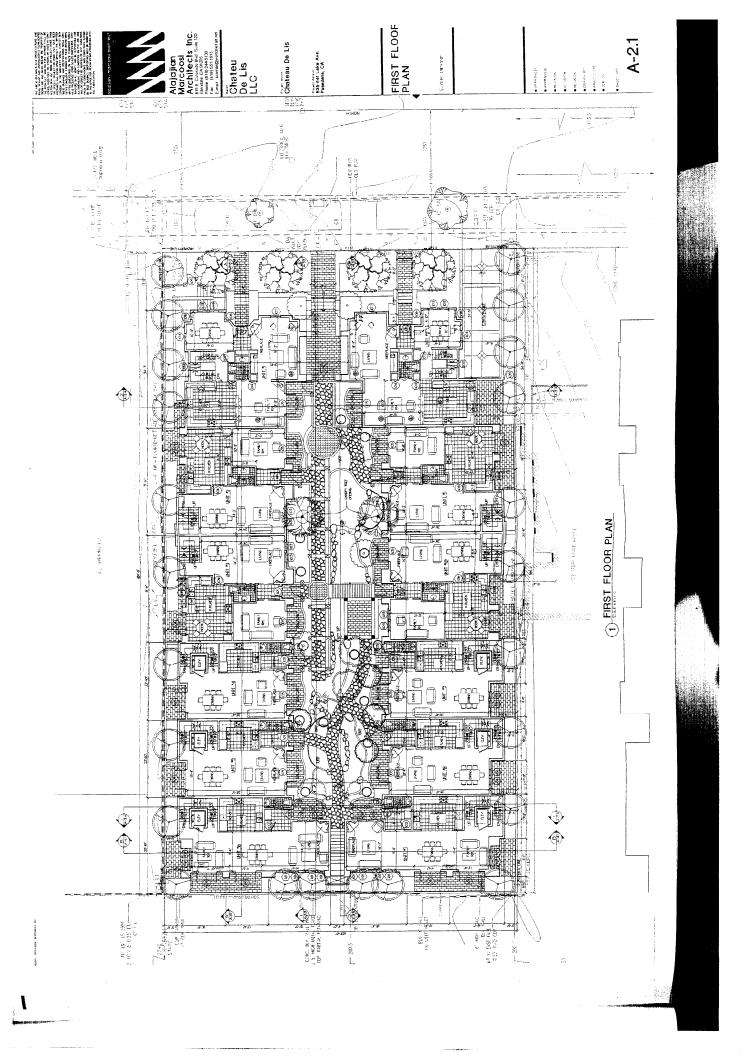
FIELD DATA SHEETS / V	ISUAL I	1421 L	CIIO	11110	7177 01	1 202	Τ	·	
TREE NUMBER						ļ	<u> </u>		
TRUNK DIAMETER (INCHES)	34.22						<u> </u>		
CROWN SPREAD (NS X EW) (FEET)	55×50								
HEIGHT (ESTIMATED) (FEET)	85						1		
PHYSICAL CONDITION	+								
	+		· · · · · ·		 	1			
TRUNK LEAN	 			 	+	+	 	 	
TRUNK CAVITY	 				 	 	 	+	
TRUNK WOUND					ļ	 	 	 	
EXPOSED STRUCTURAL ROOTS					ļ	ļ	 	 	
DAMAGED / DEAD STRUCTURAL ROOTS	1						ļ	 	
FILL SOILS AT ROOT CROWN									
WEAK TRUNK / BRANCH ATTACHMENTS	X								
PREVIOUS FAILURES	1					T			
BRANCH CAVITY	1								
BRANCH WOUND	+				 				
	+				-	 	1	 	
POOR TAPER	 				ļ		+	 	
EXCESSIVE END WEIGHT	X			ļ	 		+	+	
DEAD & BROKEN BRANCHES / HANGERS	X				 	 	+	 	
THIN FOLIAGE				<u> </u>	<u> </u>	<u> </u>	1	-	
TIP DECLINE					<u></u>		ļ	 	
LEAF COLOR					l				
PRUNING DAMAGE							L		
INSECT DAMAGE IN CROWN	X				1			1	
BORERS / TERMITES	 								
MUSHROOMS / CONKS	 					 		 	
	+				 		 	 	
CANKERS / GALLS	+ ,, +				ļ		 		
TRUNK BLEEDING / OOZING	X							-	
RECOMMENDATIONS					ļ		ļ	 	
REMOVE	$\perp \times \perp$						ļ	<u> </u>	
CONSTRUCTION IMPACTED	X						l	ļ	
RELOCATE ON SITE					l				
UNSUITABLE FOR RELOCATION									
PEST / DISEASE TREATMENT									
RESTORE ORIGINAL GRADE	1								
ADJUST IRRIGATION / UNDERSTORY PLANT	1								
AERATE / APPLY MULCH	 						 	 	
	 								
MAINTENANCE PRUNING	 						 	-	
RISK LEVEL	 								
RISK	1						ļ	ļ	
SEVERE RISK	IXI								
CRITICAL RISK									
RATING									
HEALTH	D								
STRUCTURE	c-D								
AESTHETICS	Q-0								
OVERALL RATING	$\mid \mathcal{D} \mid$]	}						
ODDOLDO / COMMENTO				205 5 =					
SPECIES / COMMENTS A-EXCELLEN								_	
TREE NO. 1 BLUE GUM, Eucalypt				10-trun	KS 34	"N,	11	>	
TREE NO. o this is a severe list	c tree	butte	1 near	peop	loaul	proper	tu tar	aets	
						1 7	7	1	
TOTAL MANAGEMENT OF MANAGEMENT OF THE MANAGEMENT									
TREE NO. o suspected drought damage (un-issignted) weakened this									
TREE NO tree followed by insect attack by Evc. Longhorned Bores									
TREE NO									
and is bus been									
He regular maintengale proving to the clearly									
TREE NO MOTE : 17 1	. N 1.	أمما	TREE NO. NOTE: Base and roots of tree were not observed and are						
NOTE: Dase and more	2 BH TH	י יאשי	AUT I I	\mathbf{vol}	ואכע ואכע	<i>x и</i> и	μ		
not included in				VOL D	use we	<u>x au</u>	A AIT		

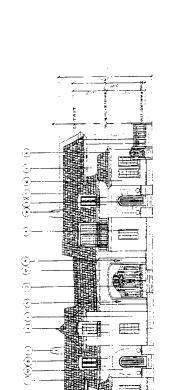
JAN. 27, 2003 CRAIG ("OTTY, CONSULTING ARBORIST

FIELD DATA SHEETS / VISUAL INSPECTION FROM GRADE

FIELD DATA SILE IS / VI					T	T	
TREE NUMBER	2			 	 	 	
TRUNK DIAMETER (INCHES)	27			ļ	 	 	l
CROWN SPREAD (NS X EW) (FEET)	52×45				-	 	
HEIGHT (ESTIMATED) (FEET)	58				ļ	<u> </u>	
PHYSICAL CONDITION					<u> </u>		
TRUNK LEAN						<u> </u>	
TRUNK CAVITY							
TRUNK WOUND							
EXPOSED STRUCTURAL ROOTS	X		1	ļ	1		
DAMAGED / DEAD STRUCTURAL ROOTS							
	$+\Delta$			 	 		
FILL SOILS AT ROOT CROWN	 		- 		 	 	
WEAK TRUNK / BRANCH ATTACHMENTS				-	 	 	
PREVIOUS FAILURES	 			<u> </u>	 		
BRANCH CAVITY				_		<u> </u>	
BRANCH WOUND	メー				<u> </u>	ļ	
POOR TAPER					<u> </u>	ļ	
EXCESSIVE END WEIGHT				ļ			ļ
DEAD & BROKEN BRANCHES / HANGERS							
THIN FOLIAGE							
TIP DECLINE	1						
LEAF COLOR		1					
PRUNING DAMAGE	X		+				
	+				1		
INSECT DAMAGE IN CROWN	+		+	<u> </u>	1	f	
BORERS / TERMITES	+				 		
MUSHROOMS / CONKS				 	+	 	
CANKERS / GALLS	 			 	 -	ļ	
TRUNK BLEEDING / OOZING				ļ		 	ļ
RECOMMENDATIONS				ļ	.	<u> </u>	
REMOVE	X			<u> </u>	ļ		
CONSTRUCTION IMPACTED	X			ļ			
RELOCATE ON SITE					<u> </u>		
UNSUITABLE FOR RELOCATION				<u></u>	<u> </u>		
PEST / DISEASE TREATMENT					1		
RESTORE ORIGINAL GRADE							
ADJUST IRRIGATION / UNDERSTORY PLANT							
AERATE / APPLY MULCH	1		1				
MAINTENANCE PRUNING			1		1		
RISK LEVEL	 					1	
RISK	 		+	 	 	 	
	X		+	 	 		
SEVERE RISK	 					 	
CRITICAL RISK			+		 	 	
RATING				 	 	ļ	
HEALTH	B			<u> </u>	 		
STRUCTURE	C		_	<u> </u>	 		
AESTHETICS	B						
OVERALL RATING	B					1	
	P				1		
SPECIES / COMMENTS A-EXCELLE	NT B-GOOD	C-FAIR D-	POOR/DE	CLINING	F-DEA	AD	
TREE NO.Z Liquidambar styr							
TREE NO.	MCI 10	1,100	<u> </u>	- V- O	- 1		
						и	
TREE NO 20 ft setback west of SW requires excavation Within							
TREE NO. 3 ft of tree trunk west side							1
TREE NO							
piviling damage - piedlo-sig lepted							
WOUNTS WI WELL IN STITUTE STITUTE STORY							
TREE NO.	I						
TREE NO.							





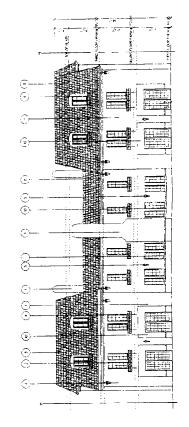


(1) EAST ELEVATION

Chateau De Lis

Chateu De Lis LLC

535-641 Late Ave Pasadens, CA



(2) WEST ELEVATION

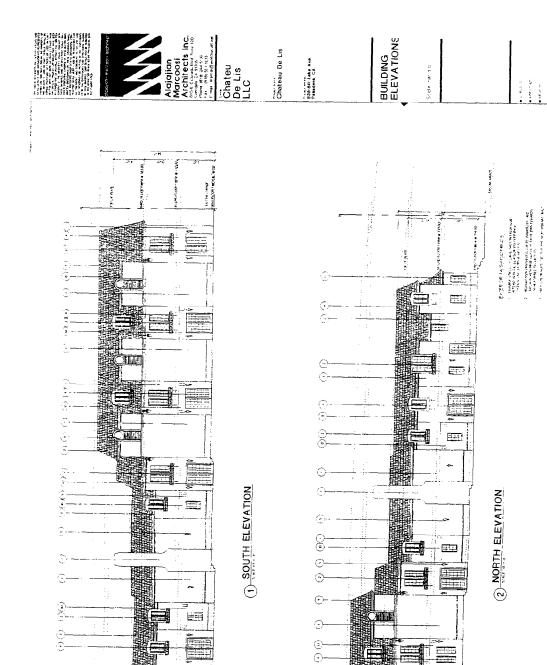
1. Leading status of least, second from with with all with the class, or so, side bush-right a water of given styles. EXTERIOR FINISH MATERIALS

BUILDING

The control of the co

6 CONTROL OFF GROUND FAIR AND FRANCES (ASTRO-1859)

THE LANK LODGE IS LONG REALD WITH A 1996 OF THE LANK LODGE IS LONG REALD WITH A 1996 OF THE LANK LODGE IS LONG REALD WITH A 1996 OF THE LANK LODGE IS LONG REALD WITH A 1996 OF THE LANK LODGE IS LONG REALD WITH A 1996 OF THE LANK LODGE IS LONG REALD WITH A 1996 OF THE LANK LODGE IS LONG REALD WITH A 1996 OF THE LANK LODGE IS LONG REALD WITH A 1996 OF THE LANK LODGE IS LODGE IN LINE WITH A 1996 OF THE LANK LODGE IS LODGE IN LINE WITH A 1996 OF THE LANK LODGE IS LODGE IN LINE WITH A 1996 OF THE LANK LODGE IS LODGE IN LINE WITH A 1996 OF THE LANK LODGE IS LODGE IN LINE WITH A 1996 OF THE LANK LODGE IS LODGE IN LINE WITH A 1996 OF THE LANK LODGE IS LODGE IN LINE WITH A 1996 OF THE LANK LODGE IN LINE WITH LODGE IN LINE WITH LODGE IN LINE WITH LANK LO



0

© ⊙

Cos 61600

A-3.2

Service of the control of the contro

Sale (11%) Interests of color (20%)
Sale (11%) Interests of color (20%) (20%)
Sale (20%) (20%) (20%)
Sale (20%) (20%) (20%)
Sale (20%) (20%)
Sale (20%) (20%)
Sale (2



E MAN

635-841 Lake Ave Pasedena, CA

FAMILY SEALO OF EQUE, SPECIFICAMINED TO THE BAY THE FAMILY OF A STATE BAY THE BAY THE

1 or 10 wc (100 ct (10) and (100 dt (10) ct (1

Chateu De Lis

4 1985 or his recommendation of the Home confidence of the Home confidence of the Home by the Oral Strategy of the Home service of the Home the Home the Home of the Home the Home of the Home the Home the Home of the Home the H

SUPLY CARLODING WITH MINE WERE CONTY.

E-VEGATE PERSH VALEFORD S.

LOURS VALEFORD TO THE BOARD WAS ARREST OF THE BOAR

000000

(a) (b) (c)

SOUTH YARD ELEVATION

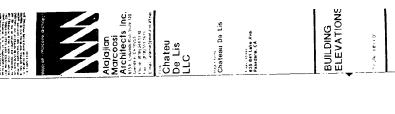
A-3.3

(2) NORTH YARD ELEVATION





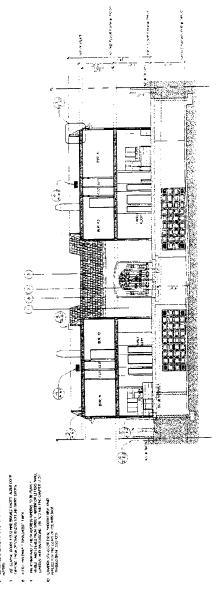




(1) WEST YARD ELEVATION

EXEQUEST NEW TRIEBLES, UNDERSTORED CONTROLLED ON TO THE STATE OF THE

COPER CLAD CORDA, WIDAA PATAAFTON AATERS



(2) EAST YARD ELEVATION